

Please write clearly in	block capitals.		
Centre number		Candidate number	
Surname			·
Forename(s)			
Candidate signature			

# GCSE GEOGRAPHY

Paper 3 Geographical applications

Monday 11 June 2018

Afternoon

Time allowed: 1 hour 15 minutes

### **Materials**

For this paper you must have:

- the Pre-release resources booklet (enclosed)
- the OS key insert (enclosed)
- a pencil
- a rubber
- a ruler.

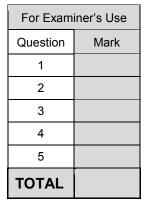
You may use a calculator.

### Instructions

- Use black ink or black ball-point pen.
- Fill in the boxes at the top of this page.
- Answer all questions.
- You must answer the questions in the spaces provided. Do **not** write outside the box around each page or on blank pages.
- Do all rough work in this book. Cross through any work you do not want to be marked.

#### Information

- The marks for questions are shown in brackets.
- The total number of marks available for this paper is 76.
- Spelling, punctuation, grammar and specialist terminology will be assessed in Questions **03.2** and **05.4**.





	tiple-choice questions, completely fill in the circle alongside the approp	riate answer.
If you want	op	own 💮
	to return to an answer previously crossed out, ring the answer you now	
	Section A Issue evaluation	
	Answer <b>all</b> questions in this section.	
	Study <b>Figure 1</b> , 'Water in the United Kingdom' in the resources bookle	et.
0 1.1	Which of the following cities has the highest annual rainfall?	
	Shade <b>one</b> circle only.	
	A Bristol	0
	<b>B</b> Glasgow	0
	C Liverpool	0
	<b>D</b> London	0
		[1 mark]
0 1.2	Give <b>two</b> effects of water stress.	[2 marks]
	1	
	2	
	2	



		3	
0	1 . 3	'Water transfer schemes will be essential to meet the growing demand for water in the UK.'	Do not write outside the box
		Do you agree? Explain your answer.  [6 marks]	
		Extra space	

Question 1 continues on the next page

Turn over ►



Extra space
Extra space



Study <b>Figure 2</b> , 'Managing water demand in Oxfordshire' in the reso	urces booklet.	outsia bo
What is the approximate area of the proposed reservoir as shown or Survey (OS) map extract?	the Ordnance	
Shade <b>one</b> circle only.		
<b>A</b> 3 km <sup>2</sup>	0	
<b>B</b> 6 km <sup>2</sup>	0	
<b>C</b> 9 km <sup>2</sup>	0	
<b>D</b> 12 km <sup>2</sup>	0	
	[1 mark]	
Describe the relief of the land in the area of the proposed reservoir.	[2 marks]	
Give <b>one</b> reason why clay is a suitable material on which to build a r	eservoir. [1 mark]	
		4
Turn over for the next question		
	What is the approximate area of the proposed reservoir as shown or Survey (OS) map extract?  Shade one circle only.  A 3 km² B 6 km² C 9 km² D 12 km²  Describe the relief of the land in the area of the proposed reservoir.	Shade one circle only.  A 3 km²  B 6 km²  C 9 km²  D 12 km²  [1 mark]  Describe the relief of the land in the area of the proposed reservoir.  [2 marks]  Give one reason why clay is a suitable material on which to build a reservoir.  [1 mark]



Study <b>Figure 2</b> , 'Managing water demand in Oxfordshire' and <b>Figure 3</b> , 'A new reservoir for Oxfordshire?' in the resources booklet.
'The physical environment provides opportunities for a range of socio-economic activities.' Use <b>Figure 2</b> and <b>Figure 3</b> to discuss this statement.  [6 marks]
Extra space




3 . 2	Do you think that the proposed reservoir development should go ahead?	Do not outside box
	Yes No	
	Tick the box to show your choice.	
	Use evidence from the resources booklet and your own understanding to explain your	
	choice. [9 marks]	
	[+3 SPaG marks]	
	Extra space	

Turn over ▶



	Do not write
	outside the
	box
	<u>  </u>
	18
End of Section A	





Turn over ▶

box



## **Section B Fieldwork**

Answer all questions in this section.

Study **Figure 4**, information collected by students about visitors to Bournemouth, a coastal town in Dorset.

## Figure 4

# Survey of 100 people staying in a hotel (carried out by questionnaire on a Saturday in August)

Origins of visitors (Where people came from)		
Scotland	4	
North East	8	
Yorkshire and the Humber	6	
East Midlands	14	
East Anglia	6	
South East	20	
South West	12	
Wales	4	
West Midlands	16	
North West	8	
Northern Ireland	2	

Visitor spending	
Accommodation	19%
Shopping	22%
Food and drink	30%
Attractions and entertainment	11%
Travel	15%
Other	3%

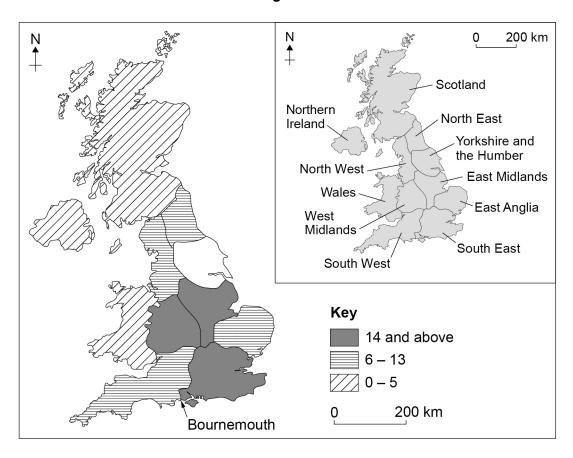


0 4. 1 Complete the map below (**Figure 5**) to show the origin of visitors to Bournemouth using the following data.

Yorkshire and the Humber 6%

[1 mark]

Figure 5



2 Describe the pattern shown by Figure 5.	[2 marks]

Question 4 continues on the next page

Turn over ▶



0 4.3	(a) Suggest <b>one</b> additional question which could be included on the visitor survey.  [1 mark]
	(b) Give one reason why your chosen question might provide useful information for the visitor survey.  [1 mark]

Study **Figure 6**, information about visitor numbers to the main tourist attractions in a city.

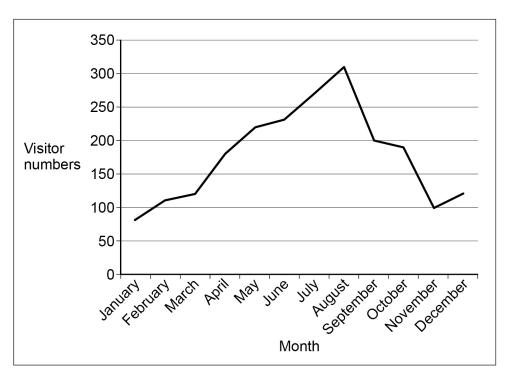
Figure 6

Visitor numbers to main tourist attractions (thousands)			
January	80		
February	110		
March	120		
April	180		
May	220		
June	230		
July	270		
August	310		
September	200		
October	190		
November	100		
December	120		



A student used the following presentation method (**Figure 7**) to show the information in **Figure 6**.

Figure 7



0 4 . 4	(a) Suggest a more appropriate method for presenting the	data shown in <b>Figure 6</b> . [1 mark]
	(b) Give a reason for your choice.	[1 mark]

Question 4 continues on the next page



Turn over ►

As part of a geographical enquiry, students carried out an environmental quality survey in one part of a town centre. The results are shown in **Figure 8**.

# Figure 8

	-2	-1	0	+1	+2	
Lots of traffic pollution				<b>√</b>		No traffic pollution
Lots of litter	<b>√</b>					No litter
Unattractive buildings					✓	Attractive buildings
Lots of vandalism		✓				No vandalism
No landscaping					✓	Good landscaping

	INO IAITUS	caping					•	Good landscaping		
0	4 . 5	What is the total	environn	nental q	juality :	score fo	or the a	rea shown in <b>Figure</b>	8? [1 mark	]
0	4 . 6	Figure 8 to meas					e of usi	ng the technique sho	wn in [2 marks	]
		Advantage								-
										_
		Disadvantage								_
										_



Do not write outside the There are no questions printed on this page Question 4 continues on the next page DO NOT WRITE ON THIS PAGE ANSWER IN THE SPACES PROVIDED

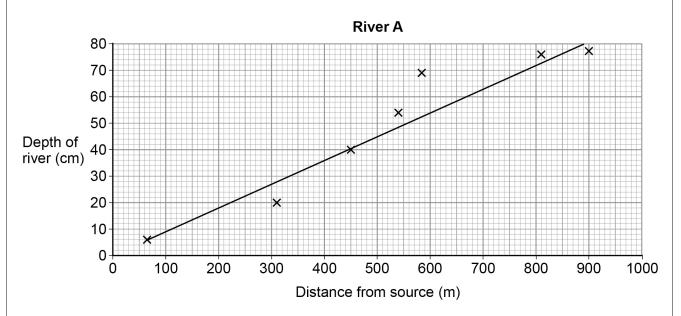
Turn over ▶

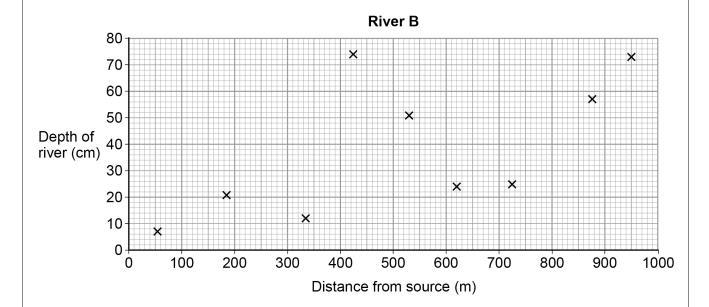
box



Students studied two different rivers over a distance of 1000 metres. For each river they measured the depth at a number of sites. The results are shown on **Figure 9**.









0	4 . 7	Complete the scattergraph for <b>River B</b> by plotting the following data.	Do not outside box
		Distance from source – 450 m	
		Depth of river – 22 cm	
		[1 mark]	
0	4.8	Draw a line of best fit on the scattergraph for <b>River B</b> . [1 mark]	
0	4 . 9	Compare the relationship between distance from source and depth of river for the two rivers.	
		[4 marks]	
		,——————————————————————————————————————	
		Extra space	
			16
			1

Turn over for the next question

Turn over ►

Do not write outside the Write the title of your **physical** geography fieldwork enquiry. Title of fieldwork enquiry \_\_\_\_\_ Explain why the chosen location was suitable for the collection of data. [2 marks] 2 Justify **one** primary data collection method used in your **physical** geography enquiry. [3 marks]



box

	Write the title of your <b>human</b> geography fieldwork enquiry.	Do not write outside the box
	Title of fieldwork enquiry	
0 5.3	Explain how <b>one</b> data presentation technique used in your <b>human</b> geography enquiry helped you to interpret the data.  [6 marks]	
	Extra space	
	Question 5 continues on the next page	




Turn over ▶

0 5. 4	For <b>one</b> of your fieldwork enquiries, assess the extent to which the accuracy of the results and the reliability of the conclusions could be improved.					
		[9 marks] [+3 SPaG marks]				
	Title of fieldwork enquiry					
	Evtra anges					
	Extra space					




		Do not write outside the
		box
		23
		25
	END OF QUESTIONS	
1		











There are no questions printed on this page DO NOT WRITE ON THIS PAGE ANSWER IN THE SPACES PROVIDED Copyright information For confidentiality purposes, from the November 2015 examination series, acknowledgements of third party copyright material will be published in a separate booklet rather than including them on the examination paper or support materials. This booklet is published after each examination series and is available for free download from www.aqa.org.uk after the live examination series.

Do not write outside the box

Permission to reproduce all copyright material has been applied for. In some cases, efforts to contact copyright-holders may have been unsuccessful and AQA will be happy to rectify any omissions of acknowledgements. If you have any queries please contact the Copyright Team, AQA, Stag Hill House, Guildford, GU2 7XJ.

Copyright © 2018 AQA and its licensors. All rights reserved.

