

General Certificate of Secondary Education Higher Tier June 2015

Geography (Specification A)

90301H

Unit 1 Physical Geography

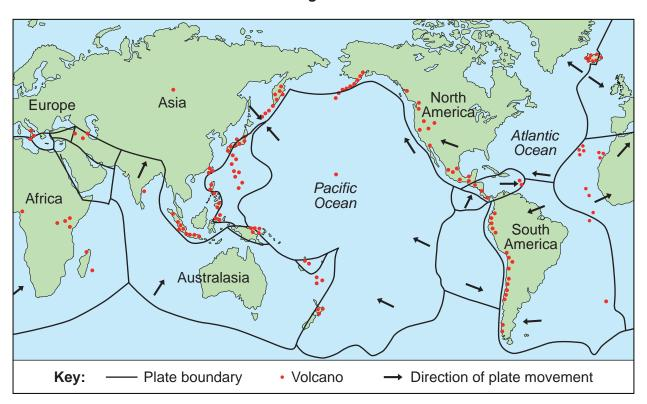
Insert

The key for Figure 13 (1:25 000 OS map extract) is on page 11.

The key for Figure 18 and Figure 23 (1:50 000 OS map extracts) is on page 12.

Detach perforated pages 11 and 12 and use when referring to the OS map extracts.

Figure 1



Source: Understanding GCSE Geography, Bowen & Pallister, Pearson Education Ltd

Figure 2



Figure 3

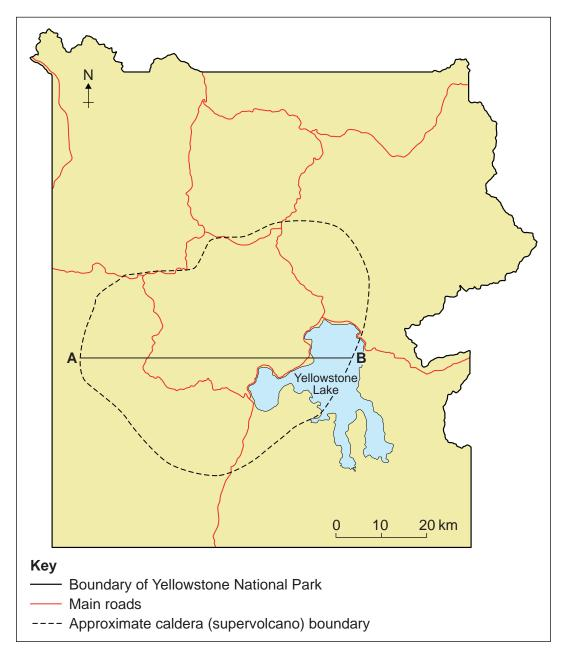


Figure 4

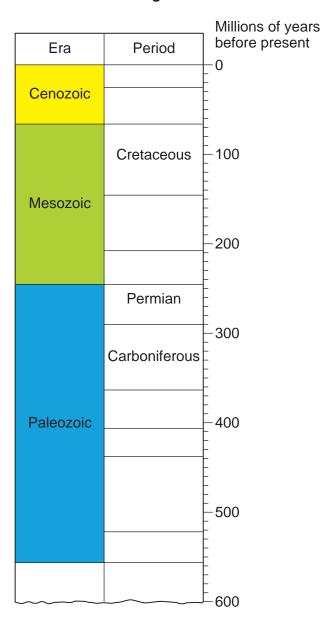


Figure 7

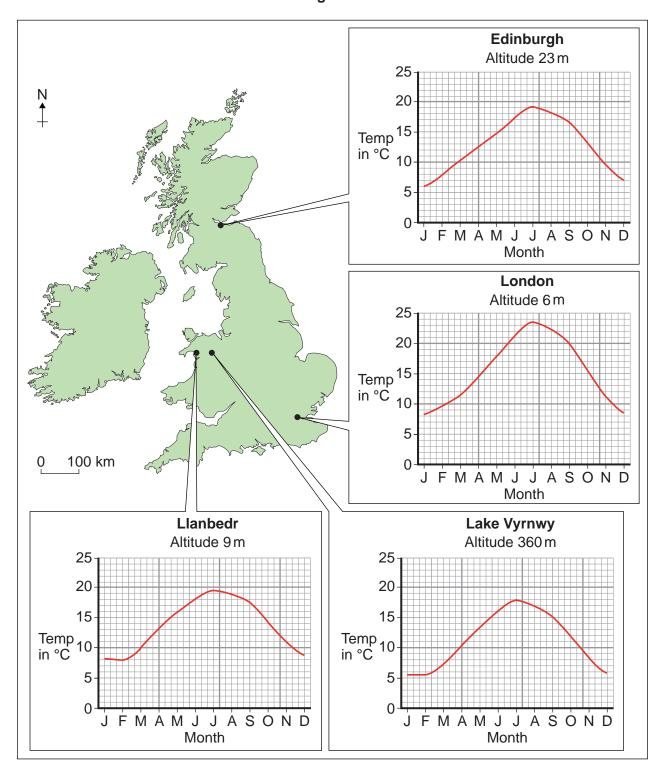


Figure 9a



Figure 9b



Figure 10

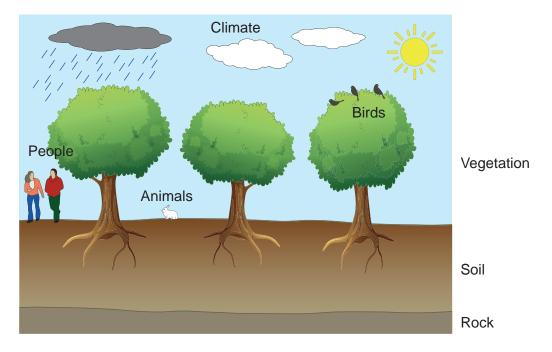
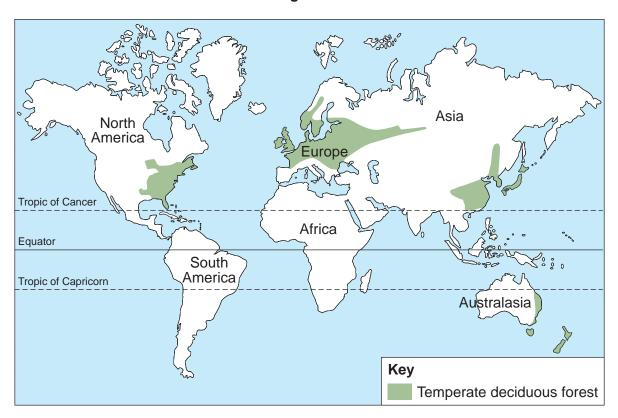


Figure 11

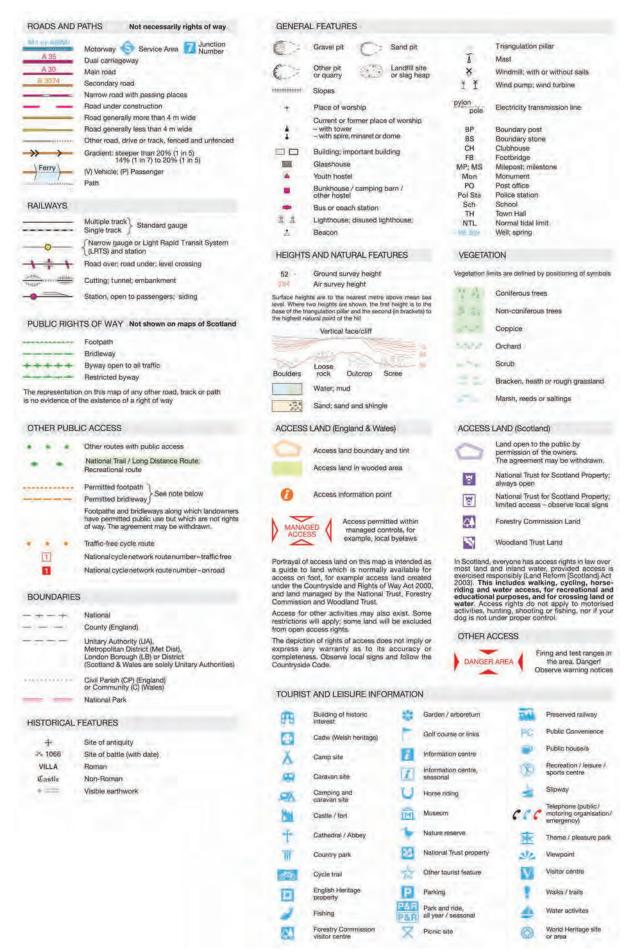


Source: Understanding GCSE Geography, Bowen & Pallister, Pearson Education Ltd

Figure 12



1:25 000 OS map extract key for Figure 13



1:50 000 OS map extract key for Figure 18 and Figure 23

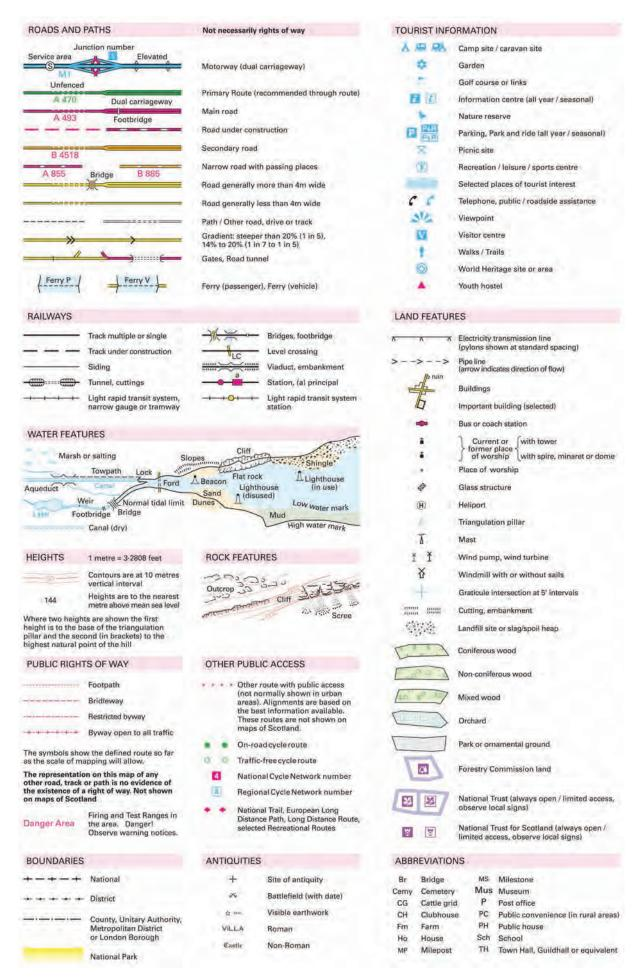
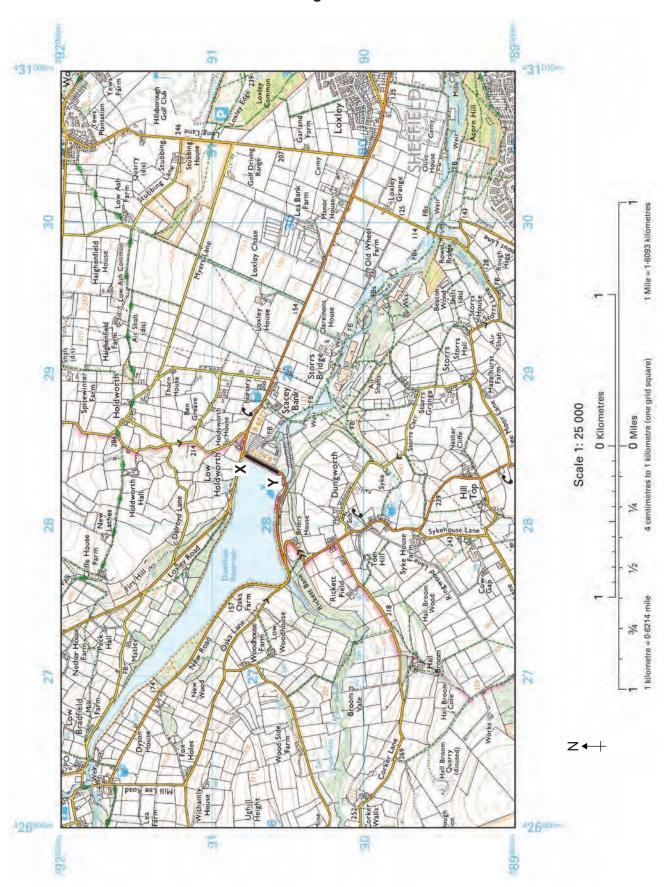


Figure 13



The key for this figure is on page 11

Figure 14a Figure 14b Population density, 2011 Rainfall, 2012 Key Rainfall (mm) Key People per square kilometre N + 3500 and above 10000 – 15000 5000 – 9999 1000 – 4999 2500 - 3499 1500 - 2499 1000 – 1499 -999 100 800 -999 600 -799 0 -99 Greater London 100 km 100 km

Figure 15



Figure 17a

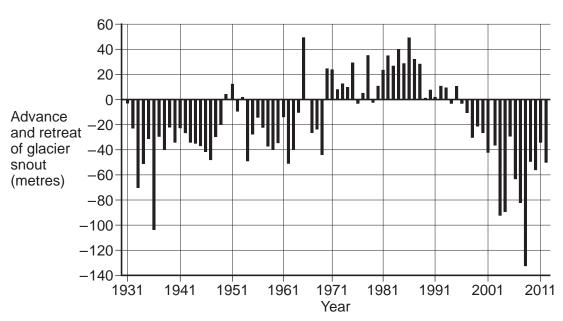
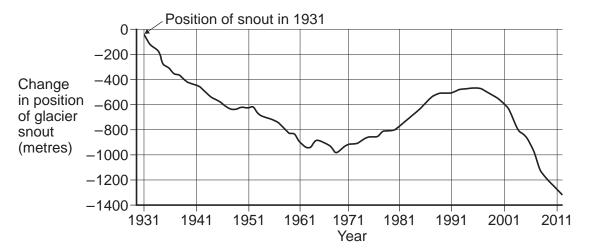
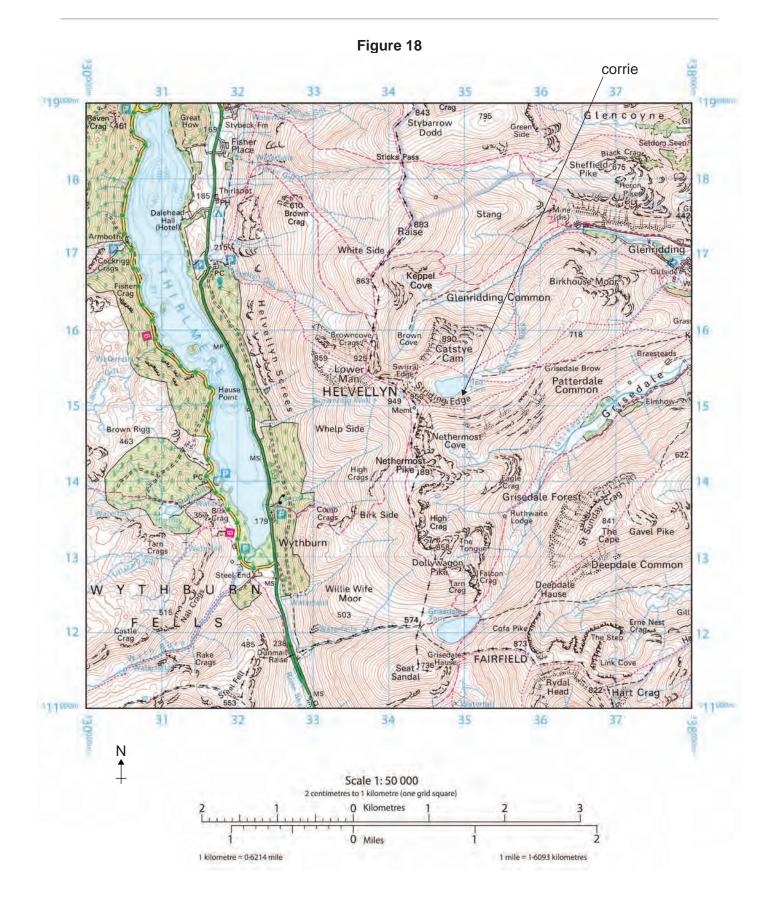


Figure 17b



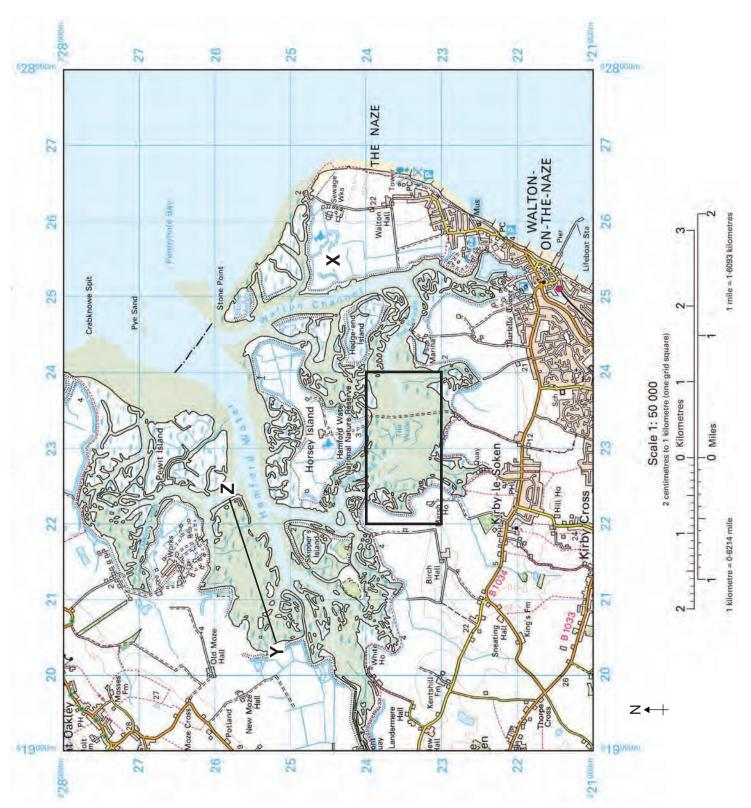


The key for this figure is on page 12

Figure 21



Figure 23



The key for this figure is on page 12

There is no resource material printed on this page

Acknowledgement of copyright-holders and publishers

Permission to reproduce all copyright material has been applied for. In some cases, efforts to contact copyright-holders have been unsuccessful and AQA will be happy to rectify any omissions of acknowledgements in future papers if notified.

Figures 2 & 21: J. Canavan

Figures 7 & 14a: © Met Office & Crown copyright. Contains public sector information licensed under the Open Government Licence v1.0

Figures 9a & 9b: TED ALJIBE/AFP/Getty Images
Figure 12: © Getty Images/E A Janes

Figures 13, 18 & 23: Reproduced by permission of Ordnance Survey on behalf of HMSO. © Crown copyright 2014. All rights reserved.

Ordnance Survey Licence number 100041328

Figure 14b: © ONS. Contains public sector information licensed under the Open Government License v1.0

Figure 15: Derek Teasdale, North Eastern Geological Society

Figures 17a & 17b: Iceland Glaciological Society

Copyright © 2015 AQA and its licensors. All rights reserved.