

General Certificate of Secondary Education Foundation Tier June 2015

# Geography (Specification A)

## 90301F

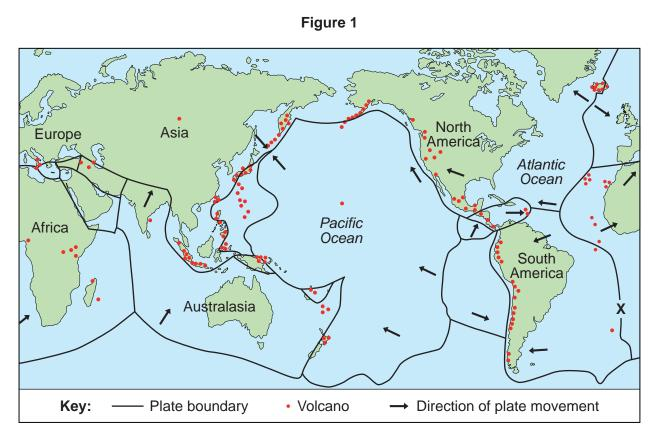
Unit 1 Physical Geography

## Insert


The key for Figure 13 (1:25 000 OS map extract) is on page 13.

<sup>A</sup> The key for Figure 17 and Figure 21 (1:50 000 OS map extracts) is on page 14.

Detach perforated pages 13 and 14 and use when referring to the OS map extracts.



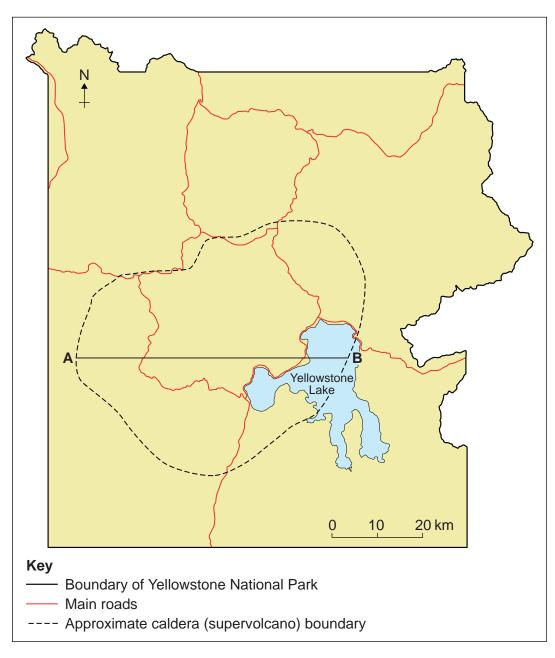
Source: Understanding GCSE Geography, Bowen & Pallister, Pearson Education Ltd



#### G/Jun15/90301F

Turn over ►





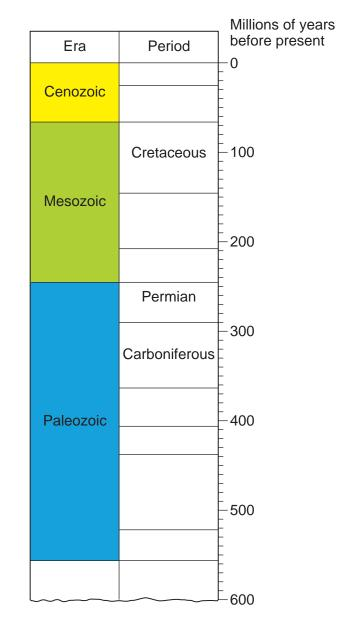


Figure 4



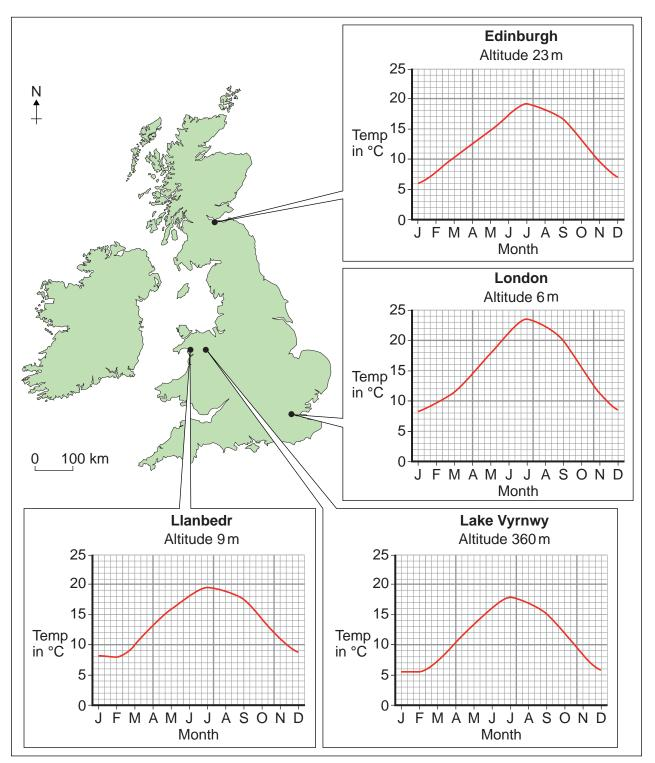
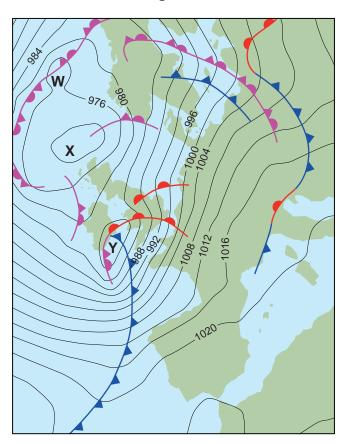


Figure 8

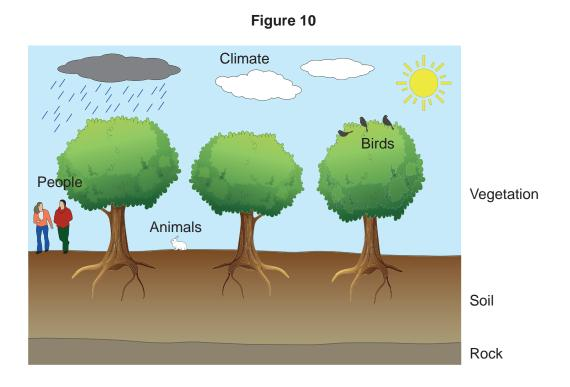


Turn over ►

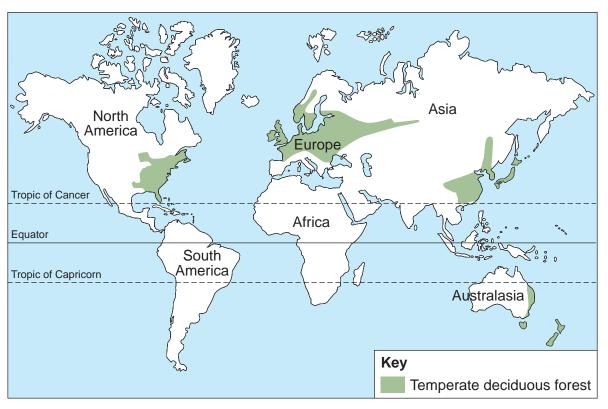


Figure 9b







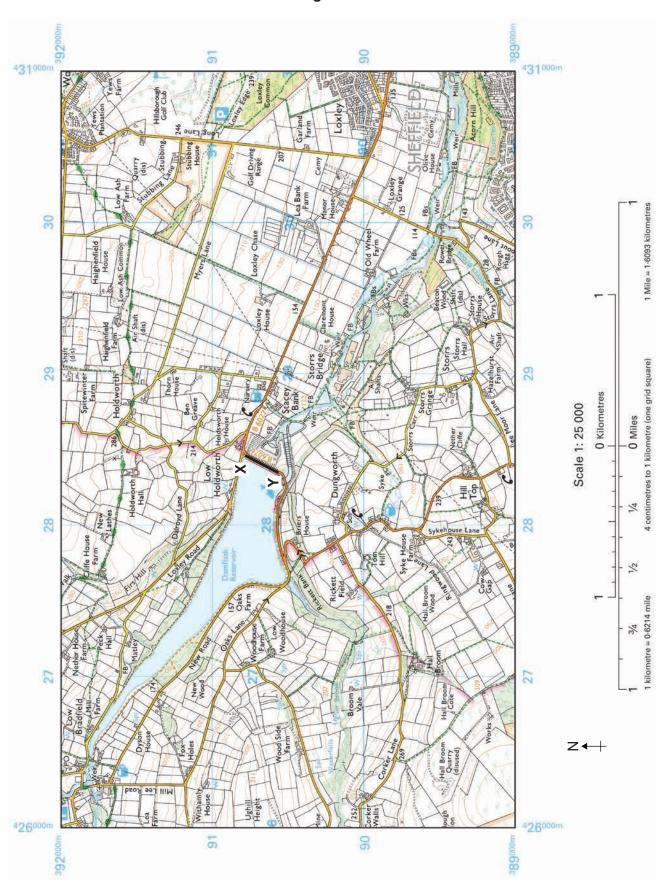


Source: Understanding GCSE Geography, Bowen and Pallister, Pearson Education Ltd



Figure 12





The key for this figure is on page 13

### 1:25 000 OS map extract key for Figure 13

	PATHS Not necessarily rights of way	GENERA	AL FEATURE	5					
M1 or A6(M)	Motorway 🔄 Service Area 🔽 Junction	<b>(</b> );	Gravel pit	0:	Sand pit	<u>A</u>	Triangulation	pillar	
A 35	Dual carriageway			Anne ?		T	Mast		
A 30	Main road	6777	Other pit	600	Landfill s		Windmill; with	or without sails	
B 3074	Secondary road	80	or quarry	SALA	or slag h	eap U	Wind pump; v		
	Narrow road with passing places	mannanan	Slopes			TT	trind parties, i		
	Road under construction	+	Place of wo	ship		pylon	Electricity tran	smission line	
_	Road generally more than 4 m wide		Current or fo		of worship		5 7.990 C. 935 C. 997		
	Road generally less than 4 m wide		- with tower			BP	Boundary pos	t	
	Other road, drive or track, fenced and unfenced	•	- with spire,	minaret or d	lome	BS	Boundary stor	ne	
$\rightarrow \rightarrow$	Gradient: steeper than 20% (1 in 5)		Building; im	portant buil	Iding	CH	Clubhouse		
Forme	14% (1 in 7) to 20% (1 in 5)	8888	Glasshouse			FB MP; MS	Footbridge Milepost; mile	stone	
Ferry	(V) Vehicle; (P) Passenger		Youth hoste			Mon	Monument	310/10	
	Path	1.00	Bunkhouse	camping I	barn /	PO	Post office		
			other hostel			Pol Sta	Police station		
AILWAYS		-	Bus or coad	h station		Sch TH	School Town Hall		
	Multiple track Standard gauge	直五	Lighthouse;	disused lig	hthouse;	NTL	Normal tidal li	mit	
	Single track	~	Beacon			-W; Spr	Well; spring		
0	Sarrow gauge or Light Rapid Transit System								
	(LRTS) and station		S AND NATU	RAL FEAT	VEGET	VEGETATION			
THE P	Road over; road under; level crossing	50	Ground surv	au balabt		Venetation	limite are defined b	by positioning of symb	
tine second second	Cutting; tunnel; embankment	52 -	Air survey h			vegetation	i infints are definied t	y positioning of symp	
	Station, open to passengers; siding		hts are to the n	-	above mean	500	Coniferous tre	es	
8	clared open to parce good, coming	level. Where	two heights are s	hown, the fin	st height is to	o the	S		
		base of the tr the highest n	riangulation pillar atural point of the	hill	nd (in bracket	ts) to	Non-coniferou	is trees	
UBLIC RIGH	ITS OF WAY Not shown on maps of Scotland		Vertical fa	ce/cliff		The State of State	Coppice		
	Footpath			- all		75 0000	Orehand		
	Bridleway		. 1980 ·			75 0 0 0 60	Orchard		
++++	Byway open to all traffic	1000	Loose	CE H	ALLAN .	50 ···· *	Scrub		
	Restricted byway	Boulders	rock C	utcrop	Scree	·····	Brackan heat	h or rough grasslan	
e representatio	on on this map of any other road, track or path		Water; mud			Louis -	Dracken, near	in on rough grassian	
	the existence of a right of way	200	Condi cond	and phingle			Marsh, reeds	or saltings	
		1000	Sand; sand	and sningle	ŧ				
THER PUBL	IC ACCESS	ACCESS	LAND (Engl	and & Wal	es)	ACCES	S LAND (Scotla	nd)	
			1		/		100 C		
	Other routes with public access	$\bigcirc$	Access land	boundary	and tint	$\sim$	Land open to permission of		
	National Trail / Long Distance Route;		1/11/07/1404/14094	1000 / 7 / 995 / 1411 / 1000 / 996 /	antantan Antanan			nt may be withdrawn	
51 (F)	Recreational route		Access lance	in wooded	area		National Trust	for Scotland Proper	
	Permitted footpath	100				2	always open	0	
	Permitted bridleway See note below	0	Access info	mation poi	nt	8	National Trust	for Scotland Prope	
	Footpaths and bridleways along which landowners					2	limited access	s – observe local sig	
	have permitted public use but which are not rights	1 -	Ac	cess permi	tted within	CA	Forestry Com	mission Land	
	of way. The agreement may be withdrawn.	ACCE	GED ( m	anaged co	ntrols, for	No. of Concession, Name			
	Traffic-free cycle route		ex	ample, loca	al byelaws	1	Woodland Trust Land		
1	National cycle network route number traffic free	10-10-10-10-10-10-10-10-10-10-10-10-10-1							
A CONTRACT OF	National cycle network route number - on road		f access land of land			d as In Scotlar	nd, everyone has a d and inland wat	ccess rights in law o	
1	National cyclenetwork route number - on road		guide to land which is normally available for cess on foot, for example access land created			ated exercised	most land and inland water, provided acces exercised responsibly (Land Reform [Scotland] 2003). This includes walking, cycling, hor		
	2		Countryside an nanaged by th			riding an	nd water access	, for recreational	
OUNDARIES	3		on and Woodla		trust, Fore		nal purposes, ar ccess rights do r	nd for crossing lan not apply to motor	
+ - +	National	Access for	other activiti	es may als	o exist. So		, hunting, shootin	not apply to motor g or fishing, nor if	
120 - 10 120 - 10	County (England)		will apply; so	me land wi	il be exclu	ded uog is no	t under proper co	MILLOI.	
		of The second second second	access rights.			OTHER	ACCESS		
	Unitary Authority (UA), Metropolitan District (Met Dist),		ion of rights of any warranty						
	London Borough (LB) or District	completen	ess. Observe I	ocal signs	and follow	the	ER AREA	iring and test range the area. Danger	
	(Scotland & Wales are solely Unitary Authorities)	Countrysid	e Code.					bserve warning not	
	Civil Parish (CP) (England) or Community (C) (Wales)								
_	National Park	TOURIS	T AND LEIS	JRE INFO	RMATIO	N			
	A TRANSPIRE COLD	1997	-		COMP.	250200120200000	-	1722-022-022-022-022-022-022-022-022-022-	
		ATR -	Building of hi interest	storic	5.4	Garden / arboretum	2000	Preserved railway	
ISTORICAL	FFATLIBES				-	Golf course or links	PC	Public Convenience	
ISTORICAL	FEATURES	0.0		and the second second					
ISTORICAL	FEATURES Site of antiquity	•	Cadw (Welsh	heritage)			in the second se		
				heritage)	7	Information centre	<b>P</b>	Public house/s	
4.	Site of antiquity		Cadw (Welsh Camp site	heritage)	7			Public house/s Recreation / leisure	
-∲- ≫ 1066 VILLA	Site of antiquity Site of battle (with date)	<ul> <li>A</li> <li>A</li> <li>A</li> <li>A</li> </ul>		heritage)	i i	Information centre Information centre, seasonal	(B)	Public house/s	
* ≁ 1066	Site of antiquity Site of battle (with date) Roman Non-Roman		Camp site Caravan site			Information centre, seasonal	8	Public house/s Recreation / leisure	
↔ ≫ 1066 VILLA Castle	Site of antiquity Site of battle (with date) Roman		Camp site		2 2 U	Information centre,	8	Public house/s Recreation / leisure sports centre Slipway	
↔ ≫ 1066 VILLA Castle	Site of antiquity Site of battle (with date) Roman Non-Roman		Camp site Caravan site Camping and caravan site			Information centre, seasonal	8 *	Public house/s Recreation / leisure sports centre Slipway Telephone (public / motoring organisat	
↔ ≫ 1066 VILLA Castle	Site of antiquity Site of battle (with date) Roman Non-Roman	100 200 200 200 200 200 200 200 200 200	Camp site Caravan site Camping and		i U ش	Information centre, seasonal Horse riding	® * *	Public house/s Recreation / leisure sports centre Slipway Telephone (public/	
or ≫ 1066 VILLA Castle	Site of antiquity Site of battle (with date) Roman Non-Roman		Camp site Caravan site Camping and caravan site			Information centre, seasonal Horse riding	© * * *	Public house/s Recreation / leisure sports centre Slipway Telephone (public/ motoring organisat emergency)	
↔ ≫ 1066 VILLA Castle	Site of antiquity Site of battle (with date) Roman Non-Roman		Camp site Caravan site Camping and caravan site Castle / fort Cathedral / A			Information centre, seasonal Horse riding Museum Nature reserve	♥ ★ ¢¢¢¢	Public house/s Recreation / leisure sports centre Slipway Telephone (public / motoring organisat emergency) Theme / pleasure p	
or ≫ 1066 VILLA Castle	Site of antiquity Site of battle (with date) Roman Non-Roman	₩ ₩ ₩	Camp site Caravan site Camping and caravan site Castle / fort			Information centre, seasonal Horse riding Museum	♥ ★ € € € ★ *	Public house/s Recreation / leisure sports centre Slipway Telephone (public/ motoring organisat emergency)	
or ↔ 1066 VILLA Castle	Site of antiquity Site of battle (with date) Roman Non-Roman		Camp site Caravan site Camping and caravan site Castle / fort Cathedral / A Country park			Information centre, seasonal Horse riding Museum Nature reserve	♥ ★ <i>CCC</i> ★ ★	Public house/s Recreation / leisure sports centre Slipway Telephone (public / motoring organisati emergency) Theme / pleasure p	
or ≫ 1066 VILLA Castle	Site of antiquity Site of battle (with date) Roman Non-Roman	20 20 20 20 20 20 20 20 20 20 20 20 20 2	Camp site Caravan site Camping and caravan site Castle / fort Cathedral / A Country park Cycle trail	bbey		Information centre, seasonal Horse riding Museum Nature reserve National Trust proper	♥ ★ <i>CCC</i> ★ ★ *	Public house/s Recreation / leisure sports centre Slipway Telephone (public/ motoring organisati emergency) Theme / pleasure p Viewpoint	
↔ ≫ 1066 VILLA Castle	Site of antiquity Site of battle (with date) Roman Non-Roman		Camp site Caravan site Camping and caravan site Castle / fort Cathedral / A Country park Cycle trail English Herit	bbey		Information centre, seasonal Horse riding Museum Nature reserve National Trust proper	■ ⊗ <i>*</i> * * * * *	Public house/s Recreation / leisure sports centre Slipway Telephone (public/ motoring organisat emergency) Theme / pleasure p Viewpoint	
↔ ≫ 1066 VILLA Castle	Site of antiquity Site of battle (with date) Roman Non-Roman		Camp site Caravan site Camping and caravan site Castle / fort Cathedral / A Country park Cycle trail English Herit property	bbey		Information centre, seasonal Horse riding Museum Nature reserve National Trust proper Other tourist feature	♥ ★ CCC ★ * * * * * * * * * * * * *	Public house/s Recreation / leisure sports centre Slipway Telephone (public/ motoring organisat emergency) Theme / pleasure p Viewpoint Visitor centre Walks / trails	
≫ 1066 VILLA €astle	Site of antiquity Site of battle (with date) Roman Non-Roman		Camp site Caravan site Camping and caravan site Castle / fort Cathedral / A Country park Cycle trail English Herit	bbey		Information centre, seasonal Horse riding Museum Nature reserve National Trust proper Other tourist feature Parking	■ ⊗ <i>c</i> : : : ★ • • • • •	Public house/s Recreation / leisure sports centre Slipway Telephone (public/ motoring organisat emergency) Theme / pleasure p Viewpoint Visitor centre	

Forestry Commission visitor centre

Picnic site

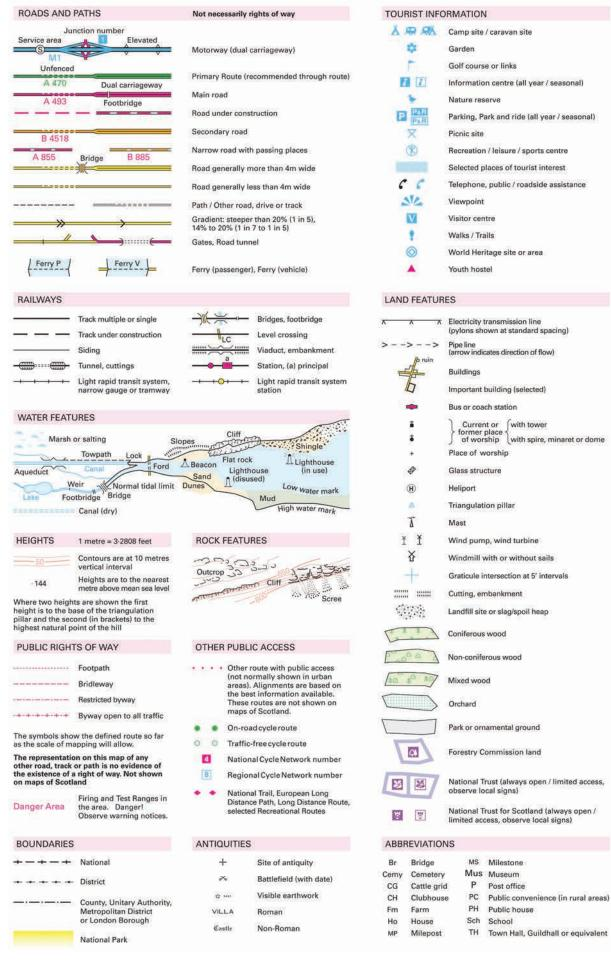
**C4** 

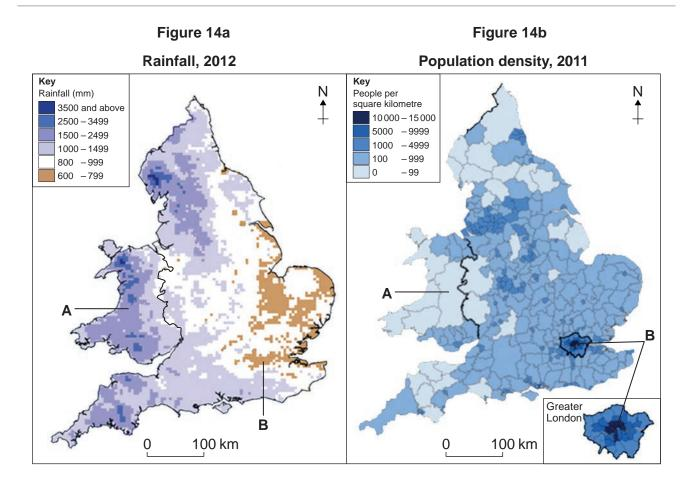
Turn over ►

World Heritage site or area

 $\bigcirc$ 

#### 1:50 000 OS map extract key for Figure 17 and Figure 21

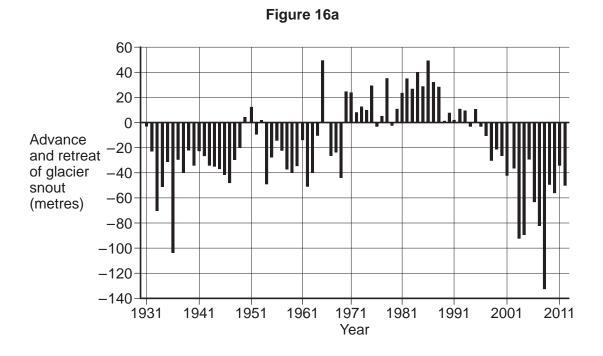




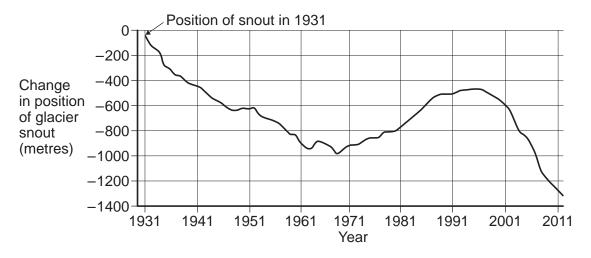




Ζ

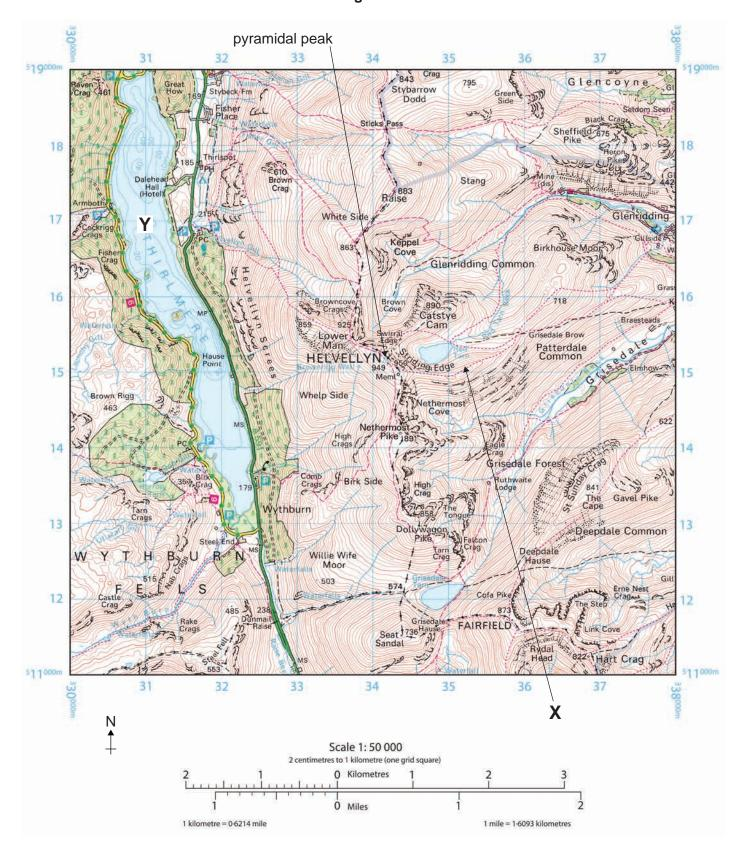







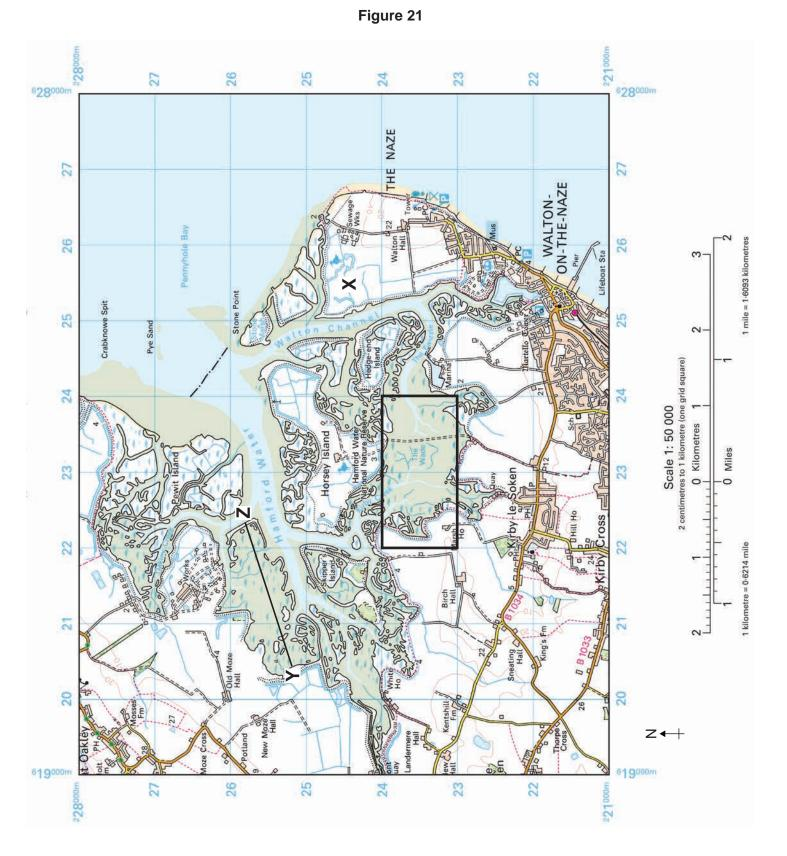
### 17





The key for this figure is on page 14





The key for this figure is on page 14

### There is no resource material printed on this page

Acknowledgement of copyright-holders and publishers

Permission to reproduce all copyright material has been applied for. In some cases, efforts to contact copyright-holders have been unsuccessful and AQA will be happy to rectify any omissions of acknowledgements in future papers if notified.

Figures 2 & 19:	J. Canavan
Figures 7, 8 & 14a:	© Met Office & Crown copyright. Contains public sector information licensed under the Open Government Licence v1.0
Figures 9a & 9b:	TED ALJIBE/AFP/Getty Images
Figure 12:	© Getty Images/E A Janes
Figures 13, 17 & 21:	Reproduced by permission of Ordnance Survey on behalf of HMSO. © Crown copyright 2014. All rights reserved.
	Ordnance Survey Licence number 100041328
Figure 14b:	© ONS. Contains public sector information licensed under the Open Government Licence v1.0
Figure 15:	Derek Teasdale, North Eastern Geological Society
Figures 16a & 16b:	Iceland Glaciological Society

Copyright  $\ensuremath{\mathbb{C}}$  2015 AQA and its licensors. All rights reserved.